7. Service Specification

Route: 24 & N24

Contract Reference: QC66001

This Service Specification forms section 7 of the ITT and should be read in conjunction with the ITT document, Version 1 dated 29 September 2011.

You are formally invited to tender for the provision of the bus service detailed below and in accordance with this Service Specification. Tenderers must ensure that a Compliant Tender is submitted and this will only be considered for evaluation if all parts of the Tender documents, as set out in section 11, have been received by the Corporation by the Date of Tender. The Tender must be fully completed in the required format, in accordance with the Instructions to Tenderers. A Compliant Tender must comply fully with the requirements of the Framework Agreement; adhere to the requirements of the Service Specification; and reflect the price of operating the Services with new vehicles.

Terminus Points	Pimlico, Grosvenor Road and Hampstead Heath,
	South End Green
Contract Basis	Incentivised
Commencement Date	9 th November 2019
Vehicle Type	Option A: New 87 capacity, dual door, double deck diesel-electric hybrid vehicles.
	Option B: Existing New Routemaster (NRM) (see attached letter).
Current Maximum Approved Dimensions	11.3 metres long and 2.55 metres wide
New Vehicles Mandatory	Yes
Hybrid Price Required	Yes
Sponsored Route	No
Advertising Rights	Option A: Operator Option B: Operator (External), LBSL (Internal)
Minimum Performance Standard - Route No. 24 (Both Options)	Average Excess Wait Time - No more than 1.30 minutes
Extension Threshold - Route No. 24 (Both Options)	Average Excess Wait Time Threshold - 1.20 minutes
Minimum Operated Mileage Standard - Route No. 24 (Both Options)	No less than 98%
Departing On Time - Route No. N24 (Both Options)	Departing on Time - No less than 86%
Minimum Operated Mileage Standard - Route No. N24 (Both Options)	No less than 99%

The Date of Tender for this ITT is: No later than 12 Noon on Monday 26th November 2018

Tenderers should refer to section 3 of Part A for the Service Specification Explanatory Notes and Appendix B of section 5 for the Example Service Specification of the ITT document.

SERVICE SPECIFICATION

- 1) SERVICE SPEC ROUTE SPECIFICATION INFORMATION
- 2) NOTES
- 3) SCHEDULE REQUIREMENTS & PINCHPOINTS
- 4) OPERATIONAL CONSIDERATIONS
- 5) ROUTE RECORD, CURRENT PERFORMANCE, QSI BY TIME OF DAY, IBUS MILEAGE & QSI POINTS

2) NOTES

Proposed Changes:

At this time, the Corporation expects to implement a change to the existing service prior to the commencement of the new Route Agreement for Route Nos. 24 & N24.

- From March 2019, Route Nos. 24 & N24 will operate via Tottenham Court Road and Charing Cross Road in both directions.
- Please see Section 5 for a full list of streets traversed and standing arrangements

Tenderers should note that the following alterations (subject to consultation) are proposed as part of this Service Specification for introduction with the new Route Agreement:

Two options are specified:

Option 1

• No changes proposed.

Option 2

- Ex Pimlico, Grosvenor Road, Route Nos. 24 & N24 are rerouted to operate directly between Wilton Road and Victoria Station via Allington Street from March 2019.
- Please see Section 5 for a full list of streets traversed and standing arrangements

Options 1 & 2

- The designation Route No. N24 is used for contractual purposes only. This service will be marketed as Route No. 24. This includes all publicity, including destination blind displays
- Tenderers must identify the cost of the Nightly element of this service separately.

The Mayor and Transport for London (TfL) have developed a proposal for an Ultra Low Emission Zone (ULEZ) in Central London.

The ULEZ is planned to take effect during the life of this contract and will apply 24 hours a day, 7 days a week. All double deck buses operating for TfL within the zone will be required to be hybrid (to Euro VI or better emissions standard).

Operators should provide the following prices:

- 1. Annual diesel-electric hybrid price based on minimum 5 year contract.
- 2. Annual existing NRM price based on minimum 5 year contract.

Tenderers are encouraged to offer alternative vehicle options in accordance with Part 9 of their tender, including but not limited to:

- 1. Vehicles that offer genuine increased capacity and are certified as such.
- 2. Modifications to reduce emissions and fuel consumption (including energy storage, engine stop/start, extended zero-emission range and/or energy efficient components)
- 3. Existing vehicles. Separate costs must be provided both excluding and including the cost of upgrading to Euro VI standards. The inclusive costs should be on a per bus per annum basis. Please note that existing diesel vehicles will <u>NOT</u> be considered for routes which are already operated by hybrids.

3) SCHEDULE REQUIREMENTS & PINCHPOINTS

3.1) MONDAY TO FRIDAY SCHEDULE REQUIREMENTS & PINCHPOINTS OPTIONS 1 & 2

Pimlico, Grosvenor Road to Hampstead Heath, South End Green		Hampstead Heath, South End Green to Pimlico, Grosvenor Road			
First departure	no later than C	530.	First departur	e no later than	0445.
0525 - 0645	Every 15 minu	utes	0440 - 0530	Every 15 min	utes
0646 - 2100	Every 10 minu	utes	0531 - 0755	Every 10 min	utes
2101 - 2400	Every 12 minu	utes	0756 - 0855	Every 8-9 m	inutes
	-			(7 buses per	hour)
0001 - 0105	Every 15 minutes		0856 - 2000	Every 10 min	utes
			2001 - 2300	Every 12 min	utes
			2301 - 0020	Every 15 min	utes
Last departure no earlier than 0100.		Last departur	e no earlier tha	an 0015.	
Pinchpoints					
Warren	0710 - 0900	10 minutes	Trafalgar	0710 - 0840	10 minutes
Street Station	1500 - 1630	10 minutes	Square,	0841 - 0900	9 minutes
			East Side	1500 - 1635	10 minutes

3.2) SATURDAY AND GOOD FRIDAY SCHEDULE REQUIREMENTS & PINCHPOINTS OPTIONS 1 & 2

Pimlico, Grosvenor Road to Hampstead		Hampstead Heath, South End Green to			
Heath, South End Green		Pimlico, Grosvenor Road			
First departure	no later than 0)530.	First departure no later than 0445.		
0525 - 0715	Every 15 min	utes	0440 - 0630	Every 15 min	utes
0716 - 0750	Every 12 min	utes	0631 - 0710	Every 12 min	utes
0751 - 2000	Every 10 minutes		0711 - 1900	Every 10 min	utes
2001 - 2400	Every 12 minutes		1901 - 2300	Every 12 min	utes
0001 - 0105	Every 15 minutes		2301 - 0020	Every 15 min	utes
Last departure no earlier than 0100.		Last departur	e no earlier tha	an 0015.	
Pinchpoints					
Warren	0930 - 1100	10 minutes	Trafalgar	0930 - 1100	10 minutes
Street Station			Square,		
			East Side		

3) SCHEDULE REQUIREMENTS & PINCHPOINTS - continued

3.3) SUNDAY AND PUBLIC HOLIDAYS (EXCEPT GOOD FRIDAY AND CHRISTMAS DAY) SCHEDULE REQUIREMENTS & PINCHPOINTS OPTIONS 1 & 2

Pimlico, Grosvenor Road to Hampstead		Hampstead Heath, South End Green to			
Heath, South E	Ind Green		Pimlico, Grosvenor Road		
First departure	no later than C)530.	First departur	First departure no later than 0445.	
0525 - 0745	Every 15 minu	utes	0440 - 0700	Every 15 min	utes
0746 - 2400	Every 12 minu	utes	0701 - 2300	Every 12 min	utes
0001 - 0105	Every 15 minutes		2301 - 0020	Every 15 min	utes
Last departure no earlier than 0100.		Last departure no earlier than 0015.			
Pinchpoints					
Warren	1045 - 1145	12 minutes	Trafalgar	1035 - 1155	12 minutes
Street Station			Square,		
			East Side		

Tenderers must identify the cost of the Boxing Day element of this service separately.

3.4) NIGHTLY OPTIONS 1 & 2

Pimlico, Grosvenor Road to Hampstead Heath, South End Green	Hampstead Heath, South End Green to Pimlico, Grosvenor Road
First departure no later than 0115.	First departure no later than 0030.
0110 - 0520 Every 30 minutes	0025 - 0435 Every 30 minutes
Last departure no earlier than 0515.	Last departure no earlier than 0430.

Tenderers must identify the cost of the Nightly element of this service separately.

4) **OPERATIONAL CONSIDERATIONS**

- 4.1) Route No. N24 should interwork with Route No. 24 to form a seamless 24 hour service.
- 4.2) Route No. 24 can suffer from unpredictable traffic delays throughout central London and in particular in the Tottenham Court Road and Camden areas (particularly on Sundays due to Camden Market).
- 4.3) Route Nos. 24 & N24 currently carry passengers across the Pimlico stand working. Therefore, passengers boarding at Lupus Street, Churchill Gardens intending to travel towards Hampstead Heath can remain on the bus at the stand. It is expected that this arrangement will continue under the new contract.
- 4.4) The central section of the Elizabeth line between Paddington and Abbey Wood is expected to open in Autumn 2019 and 3 separate services will operate from Paddington to Abbey Wood, from Paddington to Heathrow and from Liverpool Street to Shenfield. The full Elizabeth line service will operate from Reading and Heathrow to Shenfield and Abbey Wood and is expected to commence as soon after the central tunnels open as possible. There is potential for a change in passenger demand once the line becomes fully operational. A review, post opening of the Elizabeth line, will be undertaken if required.
- 4.5) The Victoria Station Upgrade (VSU) project is a scheme to enhance station capacity and relieve congestion. The project is due to finish in March 2019.

5) ROUTE RECORD, CURRENT PERFORMANCE, QSI BY TIME OF DAY, IBUS MILEAGE & QSI POINTS

- 5.1) ROUTE RECORD As per Busnet printout.
- 5.2) CURRENT PERFORMANCE As per current print out.
- 5.3) QSI BY TIME OF DAY As per current print out.
- 5.4) IBUS MILEAGE & QSI POINTS As per current print out.

LONDON BUSES - ROUTE DESCRIPTION

ROUTE 24: Pimlico, Grosvenor Road - Hampstead Heath, South End Green (24 hour service)

Date of Structural Change: 9 November 2019.Date of Service Change: 9 November 2019.Reason for Issue: New Tender - Option 1.

STREETS TRAVERSED

Towards Hampstead Heath, South End Green: Grosvenor Road, Claverton Street, Lupus Street, St George's Square, Belgrave Road, Denbigh Street, Wilton Road, Victoria Street, Grosvenor Gardens, Lower Grosvenor Place, Bressenden Place, Victoria Street, Broad Sanctuary, Parliament Square, Parliament Street, Whitehall, Charing Cross, Trafalgar Square (South Side), Trafalgar Square (East Side), St Martin's Place, Charing Cross Road, Tottenham Court Road, Hampstead Road, Camden High Street, Chalk Farm Road, Ferdinand Street, Malden Crescent, Malden Road, Southampton Road, Fleet Road.

Towards Pimlico, Grosvenor Road: South End Green [Eastern Arm], Constantine Road, Agincourt Road, Southampton Road, Malden Road, Malden Crescent, Ferdinand Street, Chalk Farm Road, Castlehaven Road, Hawley Road, Camden Street, Camden Road, Bayham Street, Crowndale Road, Hampstead Road, Harrington Square (East And South Sides), Hampstead Road, Euston Road, Tottenham Court Road, Charing Cross Road, St Martin's Place, Trafalgar Square (East Side), Charing Cross, Whitehall, Parliament Street, Parliament Square, Broad Sanctuary, Victoria Street, Vauxhall Bridge Road, Neathouse Place, Wilton Road, Denbigh Street, Belgrave Road, St George's Square, Lupus Street, Grosvenor Road.

AUTHORISED STANDS, CURTAILMENT POINTS, & BLIND DESCRIPTIONS

Please note that only stands, curtailment points, & blind descriptions as detailed in this contractual document may be used.

PIMLICO, GROSVENOR ROAD

Public stand on north side of Grosvenor Road, commencing 48 metres west of Paxton Terrace and extending 27 metres west.

Buses proceed from Grosvenor Road direct to stand, departing to Grosvenor Road. Set down in Grosvenor Road, at stop CM (BP3192 - Grosvenor Road, Last Stop on LOR: BP3192 - Grosvenor Road) and pick up in Grosvenor Road, at stop CM (BP3192 - Grosvenor Road, First Stop on LOR: BP3192 - Grosvenor Road).

AVAILABILITY:	At any time.
OPERATING RESTRICTIONS:	No more than 2 buses on Route 24 should be scheduled
	to stand at any one time.
MEAL RELIEFS:	No meal relief vehicles to stand at any time.
FERRY VEHICLES:	No ferry vehicles to park on stand at any time.
BLIND DISPLAY:	Pimlico.
OTHER INFORMATION:	Drivers must allow passenger boarding along the Pimlico
	loop to remain on the bus at the stand, if they wish to
	travel towards Victoria (or beyond). No toilet facilities
	currently available.

VICTORIA, VAUXHALL BRIDGE ROAD (WEST)

From Hampstead Heath, South End Green.

Buses proceed from Vauxhall Bridge Road via Neathouse Place departing to Wilton Road. Set down in Vauxhall Bridge Road, at Stop U (BP5380 - Victoria Station <> #, Last Stop on LOR: BP5380 - Victoria Station <> #) and pick up in Wilton Road, at Stop J (33478 -Victoria Station <>#, First Stop on LOR: 33445 - Victoria Station <>#).

From Pimlico, Grosvenor Road.

Buses proceed from Wilton Road via Allington Street, Bressenden Place and Victoria Street departing to Vauxhall Bridge Road. Set down in Wilton Road, at Stop Z1 (33478 - Victoria Station <>#, Last Stop on LOR: 33445 - Victoria Station <>#) and pick up in Vauxhall Bridge Road, at Stop U (BP5380 - Victoria Station <> #, First Stop on LOR: BP5380 - Victoria Station <> #).

AVAILABILITY:	At any time.
OPERATING RESTRICTIONS:	Turning Point Only - Buses must not stand
BLIND DISPLAY:	Victoria.

PARLIAMENT SQUARE (from HAMPSTEAD HEATH, SOUTH END GREEN)

Buses proceed from Whitehall via Parliament Street and Parliament Square departing to Parliament Street. Set down in Whitehall, at stop F (BP5568 - Westminster Stn <> / Parliament Square, Last Stop on LOR: BP5568 - Westminster Stn <> / Parliament Square) and pick up in Parliament Street, at stop C (1645 - Westminster Stn <> / Parliament Square, First Stop on LOR: 1645 - Westminster Stn <> / Parliament Square).

AVAILABILITY:
OPERATING RESTRICTIONS
BLIND DISPLAY:

At any time. Turning Point Only - Buses must not stand Parliament Square.

TRAFALGAR SQUARE (from HAMPSTEAD HEATH, SOUTH END GREEN)

Buses proceed from Trafalgar Square (East Side) via Charing Cross and Trafalgar Square (South Side) departing to Trafalgar Square (East Side). Set down in Trafalgar Square (east Side), at stop D (143 - Trafalgar Square / Charing Cross Stn <>#, Last Stop on LOR: 143 - Trafalgar Square / Charing Cross Stn <>#) and pick up in Trafalgar Square (east Side), at stop C (BP3504 - Trafalgar Sq / Charing Cross Stn <> #, First Stop on LOR: BP3504 - Trafalgar Sq / Charing Cross Stn <> #).

AVAILABILITY: BLIND DISPLAY:

At any time. OPERATING RESTRICTIONS: Turning Point Only - Buses must not stand Trafalgar Square.

CHENIES STREET (from Pimlico, Grosvenor Road)

Buses proceed from Tottenham Court Road via Chenies Street departing to Gower Street. Set down in Tottenham Court Road, at stop E (BP2028 - Percy Street, Last Stop on LOR: BP2028 - Percy Street) and pick up in Gower Street, at stop D (29676 - Chenies Street, First Stop on LOR: 29676 - Chenies Street).

AVAILABILITY: At any time. OPERATING RESTRICTIONS: Turning Point Only - Buses must not stand Tottenham Court Road. BLIND DISPLAY:

TOTTENHAM COURT ROAD (from HAMPSTEAD HEATH, SOUTH END GREEN)

Buses proceed from Bloomsbury Street via New Oxford Street departing to Tottenham Court Road. Set down in Bloomsbury Street, at stop R (29735 - Great Russell Street, Last Stop on LOR: 29735 - Great Russell Street) and pick up in Tottenham Court Road, at stop C (166 - Tottenham Court Road Station<>, First Stop on LOR: 166 - Tottenham Court Road Station<>).

AVAILABILITY: BLIND DISPLAY:

At any time. OPERATING RESTRICTIONS: Turning Point Only - Buses must not stand Tottenham Court Road.

WARREN STREET STATION, UNIVERSITY COLLEGE HOSPITAL

Public stand for four buses on nearside of slip road on south side of Euston Road between Tottenham Court Road and Gower Street, commencing 5 metres west of a point opposite lamp standard no. 301 extending 40 metres west.

From Hampstead Heath, South End Green.

Buses proceed from Hampstead Road via Euston Road to stand, departing via Euston Road, Gower Street and Grafton Way to Tottenham Court Road. Set down in Hampstead Road, at stop R (33549 - Warren Street Station <> / Euston Road, Last Stop on LOR: 33549 - Warren Street Station <> / Euston Road) and pick up in Tottenham Court Road, at stop X (8348 - Warren Street Station <>, First Stop on LOR: 8348 - Warren Street Station <>).

From Pimlico, Grosvenor Road.

Buses proceed from Tottenham Court Road via Euston Road to stand, departing via Euston Road to Gower Street. Set down in Tottenham Court Road, at stop X (8348 -Warren Street Station <>, Last Stop on LOR: 8348 - Warren Street Station <>) and pick up in Gower Street, at stop N (29674 - Gower Street / University College Hosp, First Stop on LOR: BP2167 - Torrington Place).

AVAILABILITY:	At any time.
OPERATING RESTRICTIONS:	Unscheduled curtailments only
MEAL RELIEFS:	No meal relief vehicles to stand at any time.
FERRY VEHICLES:	No ferry vehicles to park on stand at any time.
BLIND DISPLAY:	Warren Street.

MORNINGTON CRESCENT STATION (from HAMPSTEAD HEATH, SOUTH END GREEN)

Public stand for two buses on east side (offside) of Hampstead Road, commencing 49 metres south of Harrington Square (north arm) and extending 26 metres south. Buses proceed from Harrington Square (East And South Sides) via Hampstead Road to stand, departing to Hampstead Road. Set down in Harrington Square, at stop C (33291 - Mornington Crescent Station <>, Last Stop on LOR: 33291 - Mornington Crescent Station <>) and pick up in Hampstead Road, at stop A (14639 - Mornington Crescent Station <>, First Stop on LOR: 14639 - Mornington Crescent Station <>).

AVAILABILITY:	At any time.
OPERATING RESTRICTIONS:	Unscheduled curtailments only.
MEAL RELIEFS:	No meal relief vehicles to stand at any time.
FERRY VEHICLES:	No ferry vehicles to park on stand at any time.
BLIND DISPLAY:	Mornington Crescent.

CAMDEN TOWN, CAMDEN GARDENS (from Pimlico, Grosvenor Road)

Public stand for three buses on north side of Camden Gardens, commencing 3 metres west of Camden Street and extending 31 metres west to a point 3 metres east of Kentish Town Road.

Buses proceed from Camden High Street via Camden Road, Kentish Town Road and Camden Gardens to stand, departing via Camden Gardens and Camden Street to Camden Road. Set down in Camden High Street, at stop X (325 - Camden Town Station <>, Last Stop on LOR: 325 - Camden Town Station <>) and pick up in Camden Road, at stop S (324 - Camden Town Station <>, First Stop on LOR: 324 - Camden Town Station <>).

AVAILABILITY:	At any time.
OPERATING RESTRICTIONS:	Unscheduled curtailments only.
MEAL RELIEFS:	No meal relief vehicles to stand at any time.
FERRY VEHICLES:	No ferry vehicles to park on stand at any time.
BLIND DISPLAY:	Camden Town.

CHALK FARM, MORRISONS, PETROL STATION (from Pimlico, Grosvenor Road)

Public stand for two buses in slip road, commencing 30 metres south west of Chalk Farm Road and 55 metres north west of junction with Morrisons superstore access road opposite petrol station entrance, extending for 25 metres south east, at bus stop BP1806 point CH. Buses proceed from Chalk Farm Road via Morrisons Access Road to stand, departing via Morrisons Access Road to Chalk Farm Road. Set down in Chalk Farm Road, at stop CQ (33533 - Hartland Road / Camden Market, Last Stop on LOR: 33533 - Hartland Road / Camden Market) and pick up in Chalk Farm Road, at stop CE (11994 - Chalk Farm Road / Morrisons, First Stop on LOR: 11994 - Chalk Farm Road / Morrisons).

AVAILABILITY:	At any time.
OPERATING RESTRICTIONS:	Unscheduled curtailments only
MEAL RELIEFS:	No meal relief vehicles to stand at any time.
FERRY VEHICLES:	No ferry vehicles to park on stand at any time.
BLIND DISPLAY:	Chalk Farm.

HAMPSTEAD HEATH, SOUTH END GREEN (EAST)

Public stand on east side of South End Green, commencing 2 metres north of the entrance to the ladies lavatory and extending 30 metres north.

Buses proceed from Fleet Road via Pond Street, South End Road and South End Green [Eastern Arm] to stand, departing to South End Green [Eastern Arm]. Set down in Fleet Road, at Stop Z (11443 - Royal Free Hospital, Last Stop on LOR: 11443 - Royal Free Hospital) and pick up in South End Green [eastern Arm], at stop A (37425 - South End Green, First Stop on LOR: 37425 - South End Green).

AVAILABILITY: At any time. OPERATING RESTRICTIONS: No more that

MEAL RELIEFS: FERRY VEHICLES: BLIND DISPLAY: OTHER INFORMATION: At any time. No more than 3 buses on Route 24 should be scheduled to stand at any one time. By arrangement. By arrangement. Hampstead Heath. LBSL toilets available 24 hours.

LONDON BUSES - ROUTE DESCRIPTION

ROUTE 24: Pimlico, Grosvenor Road - Hampstead Heath, South End Green (24 hour service)

Date of Structural Change: 10 November 2019.Date of Service Change: 10 November 2019.Reason for Issue: New Tender - Option 2.

STREETS TRAVERSED

Towards Hampstead Heath, South End Green: Grosvenor Road, Claverton Street, Lupus Street, St George's Square, Belgrave Road, Denbigh Street, Wilton Road, Allington Street, Bressenden Place, Victoria Street, Broad Sanctuary, Parliament Square, Parliament Street, Whitehall, Charing Cross, Trafalgar Square (South Side), Trafalgar Square (East Side), St Martin's Place, Charing Cross Road, Tottenham Court Road, Hampstead Road, Camden High Street, Chalk Farm Road, Ferdinand Street, Malden Crescent, Malden Road, Southampton Road, Fleet Road.

Towards Pimlico, Grosvenor Road: South End Green [Eastern Arm], Constantine Road, Agincourt Road, Southampton Road, Malden Road, Malden Crescent, Ferdinand Street, Chalk Farm Road, Castlehaven Road, Hawley Road, Camden Street, Camden Road, Bayham Street, Crowndale Road, Hampstead Road, Harrington Square (East And South Sides), Hampstead Road, Euston Road, Tottenham Court Road, Charing Cross Road, St Martin's Place, Trafalgar Square (East Side), Charing Cross, Whitehall, Parliament Street, Parliament Square, Broad Sanctuary, Victoria Street, Vauxhall Bridge Road, Neathouse Place, Wilton Road, Denbigh Street, Belgrave Road, St George's Square, Lupus Street, Grosvenor Road.

AUTHORISED STANDS, CURTAILMENT POINTS, & BLIND DESCRIPTIONS

Please note that only stands, curtailment points, & blind descriptions as detailed in this contractual document may be used.

PIMLICO, GROSVENOR ROAD

Public stand on north side of Grosvenor Road, commencing 48 metres west of Paxton Terrace and extending 27 metres west.

Buses proceed from Grosvenor Road direct to stand, departing to Grosvenor Road. Set down in Grosvenor Road, at stop CM (BP3192 - Grosvenor Road, Last Stop on LOR: BP3192 - Grosvenor Road) and pick up in Grosvenor Road, at stop CM (BP3192 - Grosvenor Road, First Stop on LOR: BP3192 - Grosvenor Road).

AVAILABILITY:	At any time.
OPERATING RESTRICTIONS:	No more than 2 buses on Route 24 should be scheduled
	to stand at any one time.
MEAL RELIEFS:	No meal relief vehicles to stand at any time.
FERRY VEHICLES:	No ferry vehicles to park on stand at any time.
BLIND DISPLAY:	Pimlico.
OTHER INFORMATION:	Drivers must allow passenger boarding along the Pimlico
	loop to remain on the bus at the stand, if they wish to
	travel towards Victoria (or beyond). No toilet facilities
	currently available.

VICTORIA, VAUXHALL BRIDGE ROAD (WEST)

From Hampstead Heath, South End Green.

Buses proceed from Vauxhall Bridge Road via Neathouse Place departing to Wilton Road. Set down in Vauxhall Bridge Road, at Stop U (BP5380 - Victoria Station <> #, Last Stop on LOR: BP5380 - Victoria Station <> #) and pick up in Wilton Road, at Stop J (33478 -Victoria Station <>#, First Stop on LOR: 33445 - Victoria Station <>#).

From Pimlico, Grosvenor Road.

Buses proceed from Wilton Road via Allington Street, Bressenden Place and Victoria Street departing to Vauxhall Bridge Road. Set down in Wilton Road, at Stop Z1 (33478 - Victoria Station <>#, Last Stop on LOR: 33445 - Victoria Station <>#) and pick up in Vauxhall Bridge Road, at Stop U (BP5380 - Victoria Station <> #, First Stop on LOR: BP5380 - Victoria Station <> #).

AVAILABILITY:	At any time.
OPERATING RESTRICTIONS:	Turning Point Only - Buses must not stand
BLIND DISPLAY:	Victoria.

PARLIAMENT SQUARE (from HAMPSTEAD HEATH, SOUTH END GREEN)

Buses proceed from Whitehall via Parliament Street and Parliament Square departing to Parliament Street. Set down in Whitehall, at stop F (BP5568 - Westminster Stn <> / Parliament Square, Last Stop on LOR: BP5568 - Westminster Stn <> / Parliament Square) and pick up in Parliament Street, at stop C (1645 - Westminster Stn <> / Parliament Square, First Stop on LOR: 1645 - Westminster Stn <> / Parliament Square).

AVAILABILITY:
OPERATING RESTRICTIONS
BLIND DISPLAY:

At any time. Turning Point Only - Buses must not stand Parliament Square.

TRAFALGAR SQUARE (from HAMPSTEAD HEATH, SOUTH END GREEN)

Buses proceed from Trafalgar Square (East Side) via Charing Cross and Trafalgar Square (South Side) departing to Trafalgar Square (East Side). Set down in Trafalgar Square (east Side), at stop D (143 - Trafalgar Square / Charing Cross Stn <>#, Last Stop on LOR: 143 - Trafalgar Square / Charing Cross Stn <>#) and pick up in Trafalgar Square (east Side), at stop C (BP3504 - Trafalgar Sq / Charing Cross Stn <> #, First Stop on LOR: BP3504 - Trafalgar Sq / Charing Cross Stn <> #).

AVAILABILITY: BLIND DISPLAY:

At any time. OPERATING RESTRICTIONS: Turning Point Only - Buses must not stand Trafalgar Square.

CHENIES STREET (from Pimlico, Grosvenor Road)

Buses proceed from Tottenham Court Road via Chenies Street departing to Gower Street. Set down in Tottenham Court Road, at stop E (BP2028 - Percy Street, Last Stop on LOR: BP2028 - Percy Street) and pick up in Gower Street, at stop D (29676 - Chenies Street, First Stop on LOR: 29676 - Chenies Street).

AVAILABILITY: At any time. OPERATING RESTRICTIONS: Turning Point Only - Buses must not stand Tottenham Court Road. BLIND DISPLAY:

TOTTENHAM COURT ROAD (from HAMPSTEAD HEATH, SOUTH END GREEN)

Buses proceed from Bloomsbury Street via New Oxford Street departing to Tottenham Court Road. Set down in Bloomsbury Street, at stop R (29735 - Great Russell Street, Last Stop on LOR: 29735 - Great Russell Street) and pick up in Tottenham Court Road, at stop C (166 - Tottenham Court Road Station<>, First Stop on LOR: 166 - Tottenham Court Road Station<>).

AVAILABILITY: BLIND DISPLAY:

At any time. OPERATING RESTRICTIONS: Turning Point Only - Buses must not stand Tottenham Court Road.

WARREN STREET STATION, UNIVERSITY COLLEGE HOSPITAL

Public stand for four buses on nearside of slip road on south side of Euston Road between Tottenham Court Road and Gower Street, commencing 5 metres west of a point opposite lamp standard no. 301 extending 40 metres west.

From Hampstead Heath, South End Green.

Buses proceed from Hampstead Road via Euston Road to stand, departing via Euston Road, Gower Street and Grafton Way to Tottenham Court Road. Set down in Hampstead Road, at stop R (33549 - Warren Street Station <> / Euston Road, Last Stop on LOR: 33549 - Warren Street Station <> / Euston Road) and pick up in Tottenham Court Road, at stop X (8348 - Warren Street Station <>, First Stop on LOR: 8348 - Warren Street Station <>).

From Pimlico, Grosvenor Road.

Buses proceed from Tottenham Court Road via Euston Road to stand, departing via Euston Road to Gower Street. Set down in Tottenham Court Road, at stop X (8348 -Warren Street Station <>, Last Stop on LOR: 8348 - Warren Street Station <>) and pick up in Gower Street, at stop N (29674 - Gower Street / University College Hosp, First Stop on LOR: BP2167 - Torrington Place).

AVAILABILITY:	At any time.
OPERATING RESTRICTIONS:	Unscheduled curtailments only
MEAL RELIEFS:	No meal relief vehicles to stand at any time.
FERRY VEHICLES:	No ferry vehicles to park on stand at any time.
BLIND DISPLAY:	Warren Street.

MORNINGTON CRESCENT STATION (from HAMPSTEAD HEATH, SOUTH END GREEN)

Public stand for two buses on east side (offside) of Hampstead Road, commencing 49 metres south of Harrington Square (north arm) and extending 26 metres south. Buses proceed from Harrington Square (East And South Sides) via Hampstead Road to stand, departing to Hampstead Road. Set down in Harrington Square, at stop C (33291 - Mornington Crescent Station <>, Last Stop on LOR: 33291 - Mornington Crescent Station <>) and pick up in Hampstead Road, at stop A (14639 - Mornington Crescent Station <>, First Stop on LOR: 14639 - Mornington Crescent Station <>).

AVAILABILITY:	At any time.
OPERATING RESTRICTIONS:	Unscheduled curtailments only.
MEAL RELIEFS:	No meal relief vehicles to stand at any time.
FERRY VEHICLES:	No ferry vehicles to park on stand at any time.
BLIND DISPLAY:	Mornington Crescent.

CAMDEN TOWN, CAMDEN GARDENS (from Pimlico, Grosvenor Road)

Public stand for three buses on north side of Camden Gardens, commencing 3 metres west of Camden Street and extending 31 metres west to a point 3 metres east of Kentish Town Road.

Buses proceed from Camden High Street via Camden Road, Kentish Town Road and Camden Gardens to stand, departing via Camden Gardens and Camden Street to Camden Road. Set down in Camden High Street, at stop X (325 - Camden Town Station <>, Last Stop on LOR: 325 - Camden Town Station <>) and pick up in Camden Road, at stop S (324 - Camden Town Station <>, First Stop on LOR: 324 - Camden Town Station <>).

AVAILABILITY:	At any time.
OPERATING RESTRICTIONS:	Unscheduled curtailments only.
MEAL RELIEFS:	No meal relief vehicles to stand at any time.
FERRY VEHICLES:	No ferry vehicles to park on stand at any time.
BLIND DISPLAY:	Camden Town.

CHALK FARM, MORRISONS, PETROL STATION (from Pimlico, Grosvenor Road)

Public stand for two buses in slip road, commencing 30 metres south west of Chalk Farm Road and 55 metres north west of junction with Morrisons superstore access road opposite petrol station entrance, extending for 25 metres south east, at bus stop BP1806 point CH. Buses proceed from Chalk Farm Road via Morrisons Access Road to stand, departing via Morrisons Access Road to Chalk Farm Road. Set down in Chalk Farm Road, at stop CQ (33533 - Hartland Road / Camden Market, Last Stop on LOR: 33533 - Hartland Road / Camden Market) and pick up in Chalk Farm Road, at stop CE (11994 - Chalk Farm Road / Morrisons, First Stop on LOR: 11994 - Chalk Farm Road / Morrisons).

AVAILABILITY:	At any time.
OPERATING RESTRICTIONS:	Unscheduled curtailments only
MEAL RELIEFS:	No meal relief vehicles to stand at any time.
FERRY VEHICLES:	No ferry vehicles to park on stand at any time.
BLIND DISPLAY:	Chalk Farm.

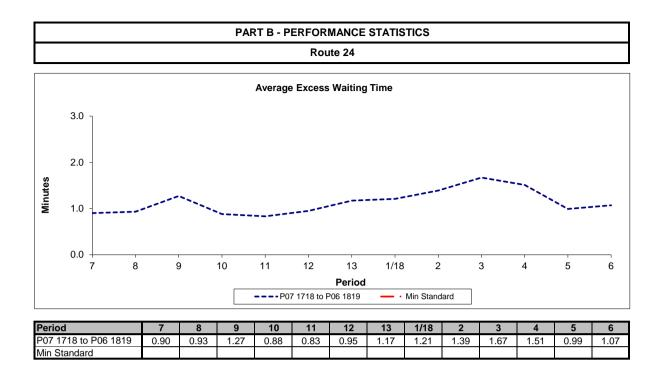
HAMPSTEAD HEATH, SOUTH END GREEN (EAST)

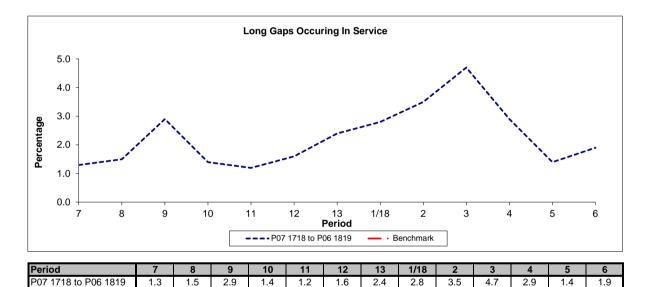
Public stand on east side of South End Green, commencing 2 metres north of the entrance to the ladies lavatory and extending 30 metres north.

Buses proceed from Fleet Road via Pond Street, South End Road and South End Green [Eastern Arm] to stand, departing to South End Green [Eastern Arm]. Set down in Fleet Road, at Stop Z (11443 - Royal Free Hospital, Last Stop on LOR: 11443 - Royal Free Hospital) and pick up in South End Green [eastern Arm], at stop A (37425 - South End Green, First Stop on LOR: 37425 - South End Green).

AVAILABILITY: At any time. OPERATING RESTRICTIONS: No more that

MEAL RELIEFS: FERRY VEHICLES: BLIND DISPLAY: OTHER INFORMATION: At any time. No more than 3 buses on Route 24 should be scheduled to stand at any one time. By arrangement. By arrangement. Hampstead Heath. LBSL toilets available 24 hours.





Note :

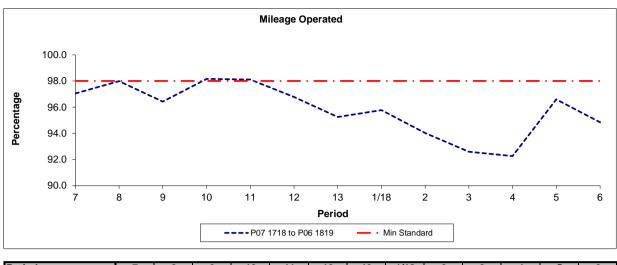
Benchmark

Reliability is actual performance under full iBus (4 weeks data).

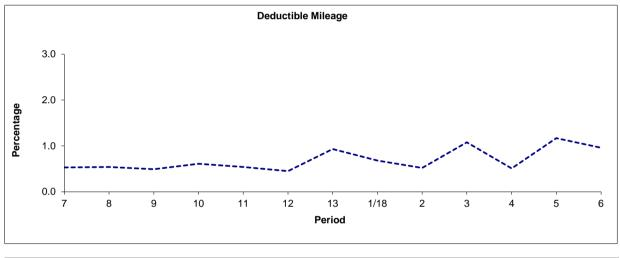
Minimum Standards and Benchmarks are those applicable under the new contract.

PART B - PERFORMANCE STATISTICS

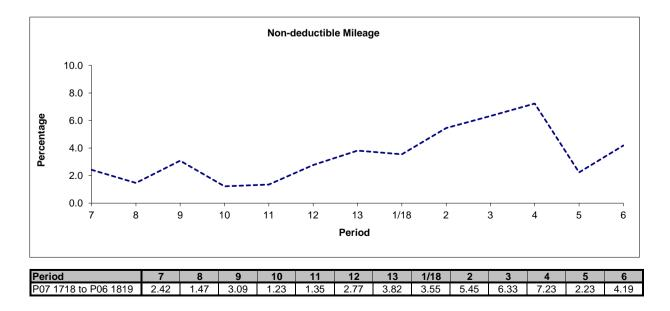
Route 24



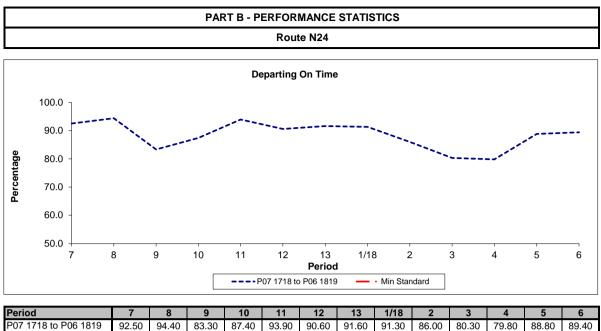
Period	7	8	9	10	11	12	13	1/18	2	3	4	5	6
P07 1718 to P06 1819	97.05	97.99	96.42	98.16	98.11	96.78	95.25	95.77	94.03	92.59	92.26	96.60	94.85
Min Standard	98.00	98.00	98.00	98.00	98.00	98.00	98.00	98.00	98.00	98.00	98.00	98.00	98.00




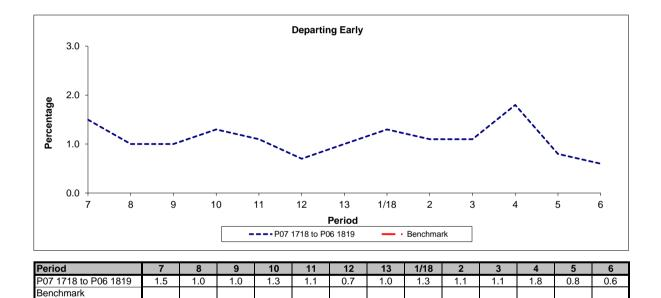
Period	7	8	9	10	11	12	13	1/18	2	3	4	5	6
P07 1718 to P06 1819	0.53	0.54	0.49	0.61	0.54	0.45	0.93	0.68	0.52	1.08	0.51	1.17	0.96



Note: Mileage is based on 4 weeks data



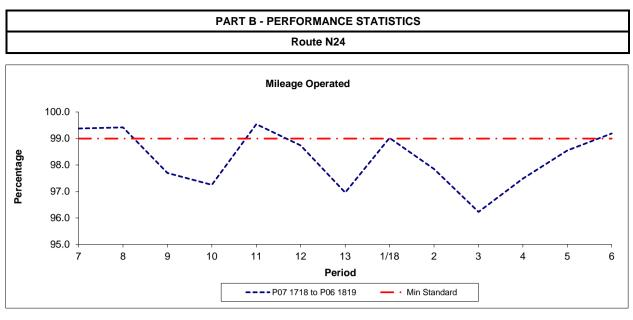




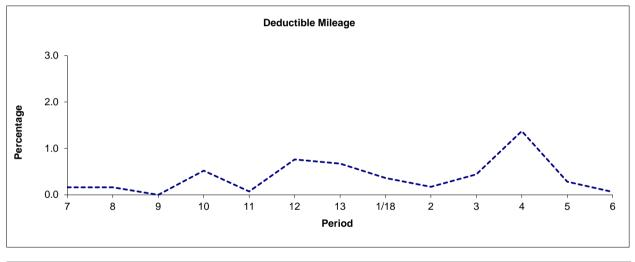
Note :

Reliability is actual performance under full iBus (4 weeks data).

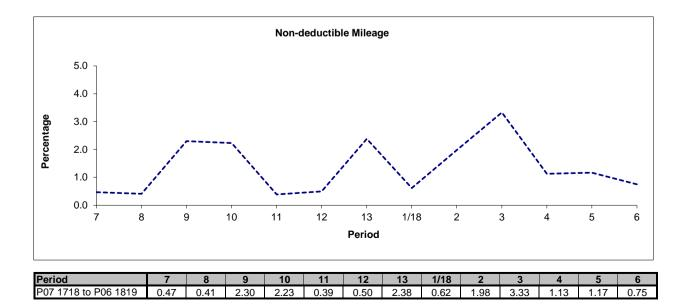
Minimum Standards and Benchmarks are those applicable under the new contract.



Period	7	8	9	10	11	12	13	1/18	2	3	4	5	6
P07 1718 to P06 1819	99.38	99.42	97.70	97.25	99.54	98.74	96.96	99.02	97.85	96.23	97.49	98.55	99.19
Min Standard	99.00	99.00	99.00	99.00	99.00	99.00	99.00	99.00	99.00	99.00	99.00	99.00	99.00



Period	7	8	9	10	11	12	13	1/18	2	3	4	5	6
P07 1718 to P06 1819	0.16	0.16	0.00	0.52	0.07	0.76	0.67	0.36	0.17	0.44	1.37	0.28	0.06



ROUTE 24 - FULL iBUS RESULTS BY TIME OF DAY QUARTERS 03/17 to 02/18 (16/09/17 - 14/09/18)

MONDAY - FRIDAY

Time Range	Expected Buses	Observed Buses	Observed Buses (%)	SWT (mins)	EWT (mins)	AWT (mins)			Probability of Waiting 20-30 mins (%)		Long Gaps (%)	Maximum Gap (mins)
05:00 - 07:00	31,895	30,576	95.9	5.83	0.63	6.45	80.8	18.5	0.7	0.0	0.3	42.0
07:00 - 10:00	77,908	74,922	96.2	4.39	0.86	5.25	88.3	10.9	0.7	0.2	1.5	63.2
10:00 - 13:00	78,021	71,674	91.9	4.22	1.64	5.86	82.7	14.8	1.9	0.6	4.3	79.0
13:00 - 16:00	76,822	74,404	96.9	4.22	1.44	5.66	85.3	12.9	1.5	0.3	3.2	82.4
16:00 - 19:00	78,936	76,673	97.1	4.23	1.09	5.31	87.6	11.3	0.9	0.2	2.1	54.2
19:00 - 22:00	76,107	75,387	99.1	4.36	0.98	5.34	87.6	11.6	0.7	0.1	1.7	58.8
22:00 - 24:00	41,493	40,319	97.2	5.27	1.03	6.31	79.5	19.2	1.2	0.1	1.1	69.5
All Locations Summary	461,182	443,955	96.3	4.38	1.16	5.54	85.9	12.7	1.1	0.3	2.4	82.4

SATURDAY

Time Range	Expected Buses	Observed Buses	Observed Buses (%)	SWT (mins)	EWT (mins)	AWT (mins)		Probability of Waiting 10-20 mins (%)		Probability of Waiting > 30 mins (%)	Long Gaps (%)	Maximum Gap (mins)
05:00 - 07:00	5,121	5,009	97.8	7.32	0.79	8.11				. ,	0.7	49.4
07:00 - 10:00	14,313	13,650	95.4	4.83	0.88	5.71	85.2	13.9	0.7	0.1	0.9	46.8
10:00 - 13:00	14,491	14,282	98.6	4.28	0.95	5.23	88.6	10.4	0.8	0.2	1.8	59.2
13:00 - 16:00	12,725	12,267	96.4	4.20	1.16	5.36	88.0	10.8	1.0	0.3	2.5	55.5
16:00 - 19:00	14,468	13,589	93.9	4.13	1.39	5.53	86.6	11.9	1.3	0.3	3.2	63.3
19:00 - 22:00	14,028	13,397	95.5	4.67	1.78	6.45	78.3	19.0	2.2	0.4	4.1	58.8
22:00 - 24:00	8,134	7,945	97.7	5.42	1.67	7.10	72.7	23.2	3.4	0.6	2.9	45.9
All Locations Summary	83,280	80,139	96.2	4.52	1.24	5.76	84.5	13.9	1.3	0.3	2.5	63.3

SUNDAY AND BANK HOLIDAYS

Time Range	Expected Buses	Observed Buses	Observed Buses (%)	SWT (mins)	EWT (mins)	AWT (mins)			Probability of Waiting 20-30 mins (%)		Long Gaps (%)	Maximum Gap (mins)
05:00 - 07:00	5,040	4,943	98.1	7.50	0.74	8.23	64.4	32.0	2.8	0.7	1.0	43.3
07:00 - 10:00	13,282	12,967	97.6	5.46	0.92	6.38	81.7	16.9	1.3	0.1	0.7	47.9
10:00 - 13:00	14,362	14,223	99.0	4.91	0.71	5.62	86.6	12.6	0.6	0.2	0.7	46.8
13:00 - 16:00	15,018	14,749	98.2	4.63	0.85	5.48	87.1	11.8	0.9	0.2	1.4	59.5
16:00 - 19:00	15,632	15,262	97.6	4.62	0.93	5.55	86.6	12.4	0.8	0.1	1.5	47.1
19:00 - 22:00	14,930	14,939	100.1	5.03	0.85	5.88	84.6	14.3	0.8	0.3	1.1	61.3
22:00 - 24:00	9,575	9,334	97.5	5.34	0.62	5.96	83.1	16.3	0.5	0.1	0.4	45.4
All Locations Summary	87,839	86,417	98.4	4.94	0.83	5.77	85.1	13.8	0.9	0.2	1.1	61.3

ALL DAYS

Time Range	Expected Buses	Observed Buses	Observed Buses (%)	SWT (mins)	EWT (mins)	AWT (mins)		Probability of Waiting 10-20 mins (%)		Probability of Waiting > 30 mins (%)	Long Gaps (%)	Maximum Gap (mins)
05:00 - 07:00	42,056	40,528	96.4	6.09	0.65	6.74	78.4	20.5	1.0	0.1	0.4	49.4
07:00 - 10:00	105,503	101,539	96.2	4.48	0.87	5.34	87.7	11.4	0.7	0.2	1.4	63.2
10:00 - 13:00	106,874	100,179	93.7	4.31	1.43	5.74	84.0	13.9	1.6	0.5	3.5	79.0
13:00 - 16:00	104,565	101,420	97.0	4.26	1.34	5.60	85.8	12.5	1.4	0.3	2.9	82.4
16:00 - 19:00	109,036	105,524	96.8	4.25	1.11	5.36	87.4	11.4	1.0	0.2	2.2	63.3
19:00 - 22:00	105,065	103,723	98.7	4.49	1.07	5.56	85.9	13.0	1.0	0.2	2.0	61.3
22:00 - 24:00	59,202	57,598	97.3	5.31	1.09	6.40	78.8	19.5	1.5	0.2	1.3	69.5
All Locations Summary	632,301	610,511	96.6	4.45	1.14	5.59	85.7	12.9	1.1	0.3	2.3	82.4

ROUTE N24 - FULL IBUS RESULTS BY TIME OF DAY QUARTERS 03/17 to 02/18 (16/09/17 - 14/09/18)

MONDAY - FRIDAY

Time Range	Expected Buses	Observed Buses	Observed Buses (%)	Linked Buses (%)	On Time (%)	Non Arrival / Not Linked (%)	Early (%)	Late (%)
00:00 - 05:00	31,131	30,274	97.2	97.6	88.1	2.6	1.5	7.8
All Locations Summary	31,131	30,274	97.2	97.6	88.1	2.6	1.5	7.8

SATURDAY

Time Range	Expected Buses	Observed Buses	Observed Buses (%)	Linked Buses (%)	On Time (%)	Non Arrival / Not Linked (%)	Not Linked Early (%)	
00:00 - 05:00	6,798	6,698	98.5	98.3	93.3		0.6	4.6
All Locations Summary	6,798	6,698	98.5	98.3	93.3	1.5	0.6	4.6

SUNDAY AND BANK HOLIDAYS

Time Range	Expected Buses	Buses Buses		Linked Buses (%)	On Time (%) Non Arrival / Not Linked (%) Early (%)		Late (%)	
00:00 - 05:00	7,198	6,999	97.2	96.9	84.7	4.0	0.6	10.7
All Locations Summary	7,198	6,999	97.2	96.9	84.7	4.0	0.6	10.7

ALL DAYS

Time Range	Expected Buses	Buses Buses (Linked Buses (%)	On Time (%)	Non Arrival / Not Linked Early (%) (%)		Late (%)
00:00 - 05:00	45,127	43,971	97.4	97.6	88.4	2.7	1.1	7.8
All Locations Summary	45,127	43,971	97.4	97.6	88.4	2.7	1.1	7.8

te: 24							Tranche 660		
/ice Change: e: 23/06/2018			Reason	for Issue		Option 1 - Tott	enham Court Road 2-way worki	ng	
points are h	ighlighted.		-						
		OUT DIRECTION					BACK DIRECTION		
ning Point					Timing Point				
Code	Stop Number	Stop Name	Metres	Miles	Code	Stop Number	Stop Name	Metres	Mi
PIMLGR	BP 3192	Grosvenor Road			HHTHSE	37425	S outh E nd G reen		
	20976	Grosvenor Road	141	0.09		11767	Cressy Road	251	C
	7825	Claverton S treet / Churchill Gardens	391	0.24		11440	Mansfield Road	223	(
	8396	Pimlico Academy & Library	181	0.11		11437	St Dominic's Priory	237	(
P IMLS G	7815	StGeorge's Square / Pimlico Station	365	0.23		11436	Grafton Terrace	288	(
	9813	Belgrave Road	272	0.17	MT P K MR	BP3884	Queen's Crescent	200	
	7827	Warwick Way	332	0.21		11432	Prince Of Wales Road	281	
/CSNWR	33445	Victoria Station	238	0.15		11428	Ferdinand Street	318	
	14973	Westminster Cathedral	1157	0.72		11994	Chalk Farm Road / Morrisons	152	
	20434	Westminster City Hall	241	0.15		33259	Hawley Road	437	
	7863	St James's Park Station	127	0.08		33096	Camden Gardens	220	
	20179	Westminster Abbey	312	0.19	CDTNSN	324	Camden Town Station	308	
	1645	Westminster Stn / Parliament Square	487	0.30		33260	Pratt Street	353	
	7867	Horse Guards Parade	285	0.18	MNCRSN	33291	Mornington Crescent Station	547	
F S Q E S	BP 3504	Trafalgar S q / Charing Cross S tn	541	0.34		1277	Silverdale	365	
	7823	Leicester S quare S tation	286	0.18		1275	R obert S treet	357	
	37643	Cambridge Circus	228	0.14	WARRST	33549	Warren Street Station / Euston Road	203	
	29684	Denmark Street	215	0.13					
TCTRTC		Tottenham Court Road Station							
					TCTRCC	To	tenham Court Road Station / Charing Cross	Road	
VARRST		Warren Street Station			Terkee	10		Koau	
	675	Hampstead Road / Drummond Street	1440	0.89		R 0085	Cambridge Circus	1520	
	1276	R obert Street	164	0.10		7824	Leicester S quare S tation	221	
	1278	Silverdale	383	0.24		BP3536	St Martin's Place	209	
INCRSN	14639	Mornington Crescent Station	367	0.23	TESQES	143	Trafalgar Square / Charing Cross Stn	201	
	1280	Camden High Street	305	0.19		152	Whitehall / Trafalgar S quare	224	
DTNSN	325	Camden Town Station	245	0.15		R0470	Horse Guards Parade	234	
	33533	Hartland Road / Camden Market	546	0.34		BP 5568	Westminster Stn / Parliament Square	210	
	11427	Ferdinand Street	315	0.20		128	Great S mith S treet / Westminster Abbey	662	
	11431	Prince Of Wales Road	158	0.10		7864	StJames's Park Station	262	
	11734	Malden Road	143	0.09		20472	Westminster City Hall	212	
/TPKMR	11435	Queen's Crescent	243	0.15	VCSTWC	7861	Westminster Cathedral / Victoria Stn	257	
	2698	St Dominic's Priory	388	0.24		BP 5380	Victoria Station	139	
	11439	Mansfield Road	211	0.13		7871	Warwick Way	432	
	11442	Lawn Road	300	0.19		7814	Belgrave Road	278	
HTHSE	11443	R oyal Free Hospital	278	0.17	P IMLS G	7816	St George's Square / Pimlico Station	291	
						8395	Pimlico Academy & Library	233	
						7838	Alderney Street	164	
						BP4392	Winchester Street	189	
						70	Westmoreland Terrace	261	
					P IML G R	BP 3192	Grosvenor Road	268	
		Total Route Mileage - Out Direction	11285	7.01			Total Route Mileage - Back Direction	11207	
			Metres	Miles				Metres	

Mileages highlighted in Red are a planning estimate only.

ute: 24							Tranche 660		
vice Change	50071					Option 2 - F	Re-Routed via Allington Street,		
te: 23/06/201			Reason	for Issue	9	Tottenha	n Court Road 2-way working		
I points are h	nighlighted.								
-		OUT DIRECTION					BACK DIRECTION		
iming Point					Timing Point				
Code	Stop Number	Stop Name	Metres	Miles	Code	Stop Number	Stop Name	Metres	Mil
PIMLGR	BP3192	Grosvenor Road			HHTHSE	37425	S outh End Green		
	20976	Grosvenor Road	141	0.09		11767	Cressy Road	251	0.
	7825	Claverton Street / Churchill Gardens	391	0.24		11440	Mansfield Road	223	0.
	8396	Pimlico Academy & Library	181	0.11		11437	St Dominic's Priory	237	0.
P IMLS G	7815	StGeorge's Square / Pimlico Station	365	0.23		11436	Grafton Terrace	288	0.
	9813	Belgrave Road	272	0.17	MT P K MR	BP 3884	Queen's Crescent	200	0.
	7827	Warwick Way	332	0.21		11432	Prince Of Wales Road	281	0.
VCSNWR	33445	Victoria Station	238	0.15		11428	Ferdinand Street	318	0.
	14973	Westminster Cathedral	567	0.35		11994	Chalk Farm Road / Morrisons	152	0.
	20434	Westminster City Hall	241	0.15		33259	Hawley Road	437	0.
	7863	StJames's Park Station	127	0.08		33096	Camden Gardens	220	0.
	20179	Westminster Abbey	312	0.19	CDTNSN	324	Camden Town Station	308	0
	1645	Westminster Stn / Parliament Square	487	0.30		33260	P ratt S treet	353	0
	7867	Horse Guards Parade	285	0.18	MN C R S N	33291	Mornington Crescent Station	547	0
TFSQES	BP3504	Trafalgar S q / C haring C ross S tn	541	0.34		1277	S ilverdale	365	0
	7823	Leicester S quare S tation	286	0.18		1275	R obert S treet	357	0
	37643	Cambridge Circus	228	0.14	WARRST	33549	Warren Street Station / Euston Road	203	0
	29684	Denmark Street	215	0.13					
TCTRTC		Tottenham Court Road Station							
					TCTRCC	Ter	tenham Court Road Station / Charing Cross	Read	
WARRST		Warren Street Station			TETREE	10	termani Court Road Station / Channy Cross	Noau	
	675	Hampstead Road / Drummond Street	1440	0.89		R 0085	Cambridge Circus	1520	0.
	1276	R obert Street	164	0.10		7824	Leicester S guare S tation	221	0.
	1278	Silverdale	383	0.24		BP 3536	St Martin's Place	209	0
MNCRSN	14639	Mornington Crescent Station	367	0.23	TESQES	143	Trafalgar Square / Charing Cross Stn	201	0
	1280	Camden High Street	305	0.19		152	Whitehall / Trafalgar S quare	224	0
CDTNSN	325	Camden Town Station	245	0.15		R 0470	Horse Guards Parade	234	0
cornon	33533	Hartland Road / Camden Market	546	0.34		BP 5568	Westminster S tn / Parliament S quare	210	0
	11427	Ferdinand Street	315	0.20		128	Great Smith Street / Westminster Abbey	662	0
	11431	Prince Of Wales Road	158	0.10		7864	St James's Park Station	262	0
	11734	Malden Road	143	0.09		20472	Westminster City Hall	212	0
MT P K MR	11435	Queen's Crescent	243	0.15	VCSTWC	7861	Westminster Cathedral / Victoria S th	257	0
	2698	St Dominic's Priory	388	0.24		BP 5380	Victoria Station	139	0
	11439	Mansfield Road	211	0.13		7871	Warwick Way	432	0
	11433	Lawn Road	300	0.19		7814	Belgrave Road	278	0
ннтнѕе	11442	R oyal Free Hospital	278	0.13	P IMLS G	7814	St George's Square / Pimlico Station	2/8	0
initia L	11445	N Oyar rice nospital	278	0.17	P IIVIED G	8395	Pimlico Academy & Library	233	0
						7838	Alderney Street	164	0.
						7838 BP4392	Winchester Street	164	0
						70	Winchester Street Westmoreland Terrace	261	0
					P IML G R	BP 3192	Grosvenor Road	261	0
					TIMEON	01 3132	Closvenor road	200	- 0
		Total Route Mileage - Out Direction	10695	6.65			Total Route Mileage - Back Direction	11207	6

Mileages highlighted in Red are a planning estimate only.

Transport for London - Live Mileage List	
--	--

Route: 24

v2.0 - Mileage	directly	imported	from	Caes

Tranche 660 Option 3 - Existing routeing - Southbound via Gower Street Re-routed northbound via Allington Street Reason for Issue

Service Change: 50071 Date: 23/06/2018 QSI points are highlighted.

		OUT DIRECTION					BACK DIRECTION		
Timing Point					Timing Point	- · · ·			
Code	Stop Number	S top Name	Metres	Miles	Code	Stop Number	Stop Name	Metres	Miles
PIMLGR	BP3192	Grosvenor Road			HHTHSE	37425	S outh End Green		
	20976	Grosvenor Road	141	0.09		11767	Cressy Road	251	0.16
	7825	Claverton S treet / Churchill Gardens	391	0.24		11440	Mansfield Road	223	0.14
	8396	Pimlico Academy & Library	181	0.11		11437	St Dominic's Priory	237	0.15
P IMLS G	7815	StGeorge's Square / Pimlico Station	365	0.23		11436	Grafton Terrace	288	0.18
	9813	Belgrave Road	272	0.17	MT P K MR	BP 3884	Queen's Crescent	200	0.12
	7827	Warwick Way	332	0.21		11432	Prince Of Wales Road	281	0.17
VCSNWR	33445 14973	Victoria Station Westminster Cathedral	238	0.15		11428 11994	Ferdinand Street Chalk Farm Road / Morrisons	318 152	0.20
			241	0.15		33259		437	
	20434 7863	Westminster City Hall St James's Park Station	127	0.15		33259	Hawley Road Camden Gardens	220	0.27 0.14
	20179	Westminster Abbey	312	0.08	CDTNSN	324	Camden Gardens Camden Town Station	308	0.14
	1645	Westminster S tn / Parliament S quare	487	0.19	CDINSN	33260	Pratt Street	353	0.19
	7867	Horse Guards Parade	285	0.30	MNCRSN	33291	Mornington Crescent Station	547	0.22
TFSQES	BP 3504	Trafalgar S q / Charing Cross S th	541	0.18	IVIN C R S IN	1277	Silverdale	365	0.54
1150255	7823	Leicester S quare S tation	286	0.18		1275	R obert S treet	357	0.22
	37643	Cambridge Circus	228	0.10	WARRST	33549	Warren Street Station / Euston Road	203	0.13
	29684	Denmark Street	215	0.14	WARRENT	29674	Gower Street / University College Hosp	428	0.27
TCTRTC	166	Tottenham Court Road Station	350	0.22		BP 2167	Torrington Place	160	0.10
Ternite	BP 2028	Percy Street	215	0.13		29676	Chenies Street	229	0.14
	660	Goodge Street Station	288	0.15		29735	Great Russell Street	379	0.24
WARRST	8348	Warren Street Station	375	0.23	TCTRSG	BP 5283	Tottenham Court Road Station	490	0.30
	675	Hampstead Road / Drummond Street	214	0.13	Termolo	R 0085	Cambridge Circus	313	0.19
	1276	R obert S treet	164	0.10		7824	Leicester S guare S tation	221	0.14
	1278	Silverdale	383	0.24		BP 3536	St Martin's Place	209	0.13
MNCRSN	14639	Mornington Crescent Station	367	0.23	TFSQES	143	Trafalgar Square / Charing Cross Stn	201	0.12
	1280	Camden High Street	305	0.19		152	Whitehall / Trafalgar Square	224	0.14
CDTNSN	325	Camden Town Station	245	0.15		R0470	Horse Guards Parade	234	0.15
	33533	Hartland Road / Camden Market	546	0.34		BP 5568	Westminster Stn / Parliament Square	210	0.13
	11427	Ferdinand Street	315	0.20		128	Great Smith Street / Westminster Abbey	662	0.41
	11431	Prince Of Wales Road	158	0.10		7864	StJames's Park Station	262	0.16
	11734	Malden Road	143	0.09		20472	Westminster City Hall	212	0.13
MT P K MR	11435	Queen's Crescent	243	0.15	VCSTWC	7861	Westminster Cathedral / Victoria Stn	257	0.16
	2698	St Dominic's Priory	388	0.24		BP5380	Victoria Station	139	0.09
	11439	Mansfield Road	211	0.13		7871	Warwick Way	432	0.27
	11442	Lawn Road	300	0.19		7814	Belgrave Road	278	0.17
HHTHS E	11443	R oyal Free Hospital	278	0.17	P IMLS G	7816	StGeorge's Square / Pimlico Station	291	0.18
						8395	Pimlico Academy & Library	233	0.14
						7838	Alderney Street	164	0.10
						BP4392	Winchester S treet	189	0.12
						70	Westmoreland Terrace	261	0.16
					P IML G R	BP3192	G rosvenor R oad	268	0.17
		Total Route Mileage - Out Direction	11287	7.01			Total Route Mileage - Back Direction	11686	7.26
			Metres	Miles				Metres	Miles